Ronda to Jubrique – (1 hr : 10 min)

STEP 1. RONDA TO JUBRIQUE VIA BYPASS

El Tajo and New Bridge (Historic Bridge) has new restrictions Closed to traffic from 10:00 - 13:30 & 17:00 - 20:00

If you're visiting Ronda enroute, go to **STEP 2***. For Parking and Supermarket* Going directly Stay on the **A374** Bypass and continue to JUBRIQUE. Follow directions for **A397 SAN PEDRO & ALGECERIAS**





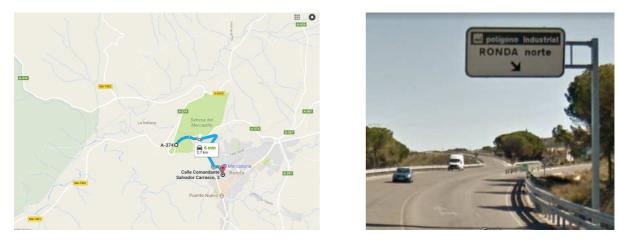
At the Roundabout with the Arches, stay in right lane, and take the second Exit (straight through) for **A-369 ALGECIRAS** (roadworks finished)



NOW Go to STEP 2.

Continue on bypass until Exit for HOSPITAL - RONDA Sur - ALGECIRAS

STEP 3. Directions for Parking, Supermarket and Ronda Centre



Coming into RONDA on the A-374 from SEVILLE - Exit @ KM 31 - RONDA norte

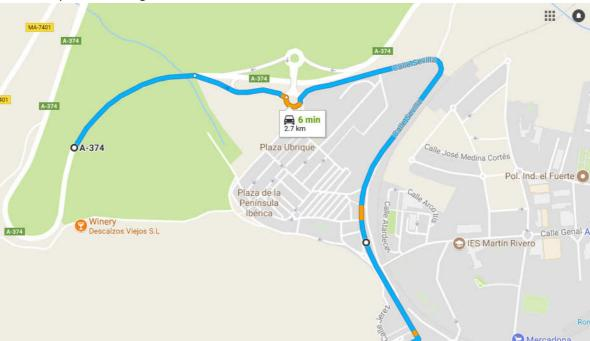


Take the first exit for **Ronda norte**, and follow these directions to the "**Parking Azul**" (Blue Parking) Off the highway, straight through roundabout, on **Calle Sevilla** go past municipal recycling, around steep curve, continue past Petrol Filling Station and Pharmacy, under footbridge.

Two lanes, stay in the left lane to go straight on (right lane turns left).

At Michelin Tyre Garage, take right (one-way system) and then two left turns.

Continue straight on Avenida Victoria, past the Hotel Sevilla, and turn right onto **Calle Comandante Salvador Corrasco**. Continue onto the next roundabout (bus station) and you will see the entrance



0 (

0

Calle Genal Ace

Ronda 🕞 Mercadona Victoria Calle Sevilla Calle Molino Hotel Catalonia Reina 🗢 Victoria Wellness & Spa ra de los Molinos Ctra. de los Adolinos O Los Amarillos Ctra. de los Molinos Ca Calle Calle Comandante Salvador Carrasco, 3 Jefer le Infantes Call

to the car park on the right.

Parking Azul is a public car park, and you pay by meter. You are only charged for business hours, so lunch time and night time is free and is calculated by the machine, hours are posted on the entrance.



It's a central spot to visit the shopping streets and especially the "**Old Town**" and "**New Bridge**" To sight see, exit the carpark at the opposite end (straight down as in photo), and continue on **Calle Comandante Salvador Corrasco** and **Calle Naranja** & **Calle Calvo Asencio** (100M in total) until you come to the main pedestrian street **Carrere Espinal** (known as Calle la bola).

Turn left, and walk to the end, across the road, and into the Plaza de Torros (Bull ring) on the left, past the restaurants is the Tourist Office, collect all the free maps and booklets on **Ronda** and the **Serrinia de Ronda** that you can get your hands on.



Exit the Parking and let's go to Mercadona Supermarket.

Exit where you came in, and immediately turn right (one-way).

(Most people exit straight onto the Bus Station roundabout, but best to do it legally) The view above is the top entrance/exit, the photo is from the roundabout with the bus station behind the camera.

Exit facing the roundabout, but do a **right turn**, and then **two left turns**, which brings you back to the same roundabout, but using the correct one-way system.

Take a **right turn** from the roundabout, and continue on **Av Andalucia** up to the next pedestrian crossing, keeping in left lane, **turn left**.

on **Av. Victoria**, change to the **right lane** after the bend, and take the **first turn right** over the railway level crossing. **Mercadona Supermarket** is on your right, enter into the underground parking (enter on the left side lane).

Over the railway, you can see the **P** signs for the under ground carpak.



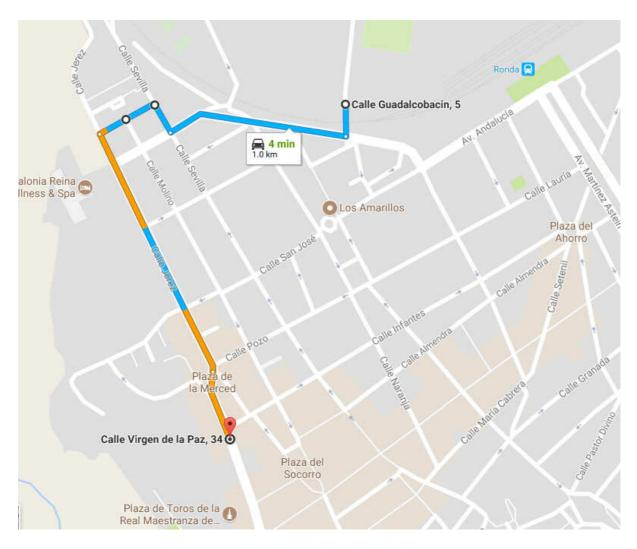
When you enter, hold onto your parking ticket, as it will be nullified at the checkout. 1 euro or 50 cent required for trollies (plenty upstairs)

When finished, at the checkout you can buy heavy duty re-useable shopping bags, or ask for light weight plastic bags (bolsas de plastico), if you haven't picked out the former, they will ask you how many plastic bags you would like.

Remember to give them the parking ticket before you pay.

Leaving Mercodona and Ronda

Note: if you're using GPS put in Jubrique Malaga 29492 and not Ubrique (which is in Cadiz province)

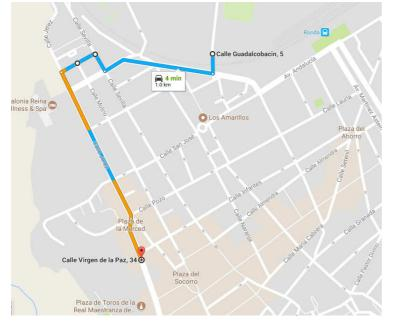


Exit the carpark ramp (on the left side lane), and (carefully) **turn left** over the railway, and take **next turn right** onto **Avenida Victoria**, and continue on straight.

You have to turn right onto **Calle Seville**, and this time **keep left** and **turn left** at the Michelin Garage, **straight** to the **end** and **turn left** onto **Calle Jerez**.

You will see the Hotel Victoria on your left, an impressive building and gardens, was a hot spot for the British Officers from the Garrison based in Gibraltar, who got their soldiers to build a railway from Algeciras to Ronda just for the hell of it! Go in and have a look around, there is also the bedroom (preserved in time) of the poet **Rilke** who used to stay there.

Follow the on **CI Jerez** towards the Bull Ring "Plaza de Toros" (The oldest one in Spain)



Continue on past the "Bull Ring", over the" New Bridge" (the old one fell down) through the old town, and down past the French barracks into the "Barrio de San Francisco" (Old Town with fortified Walls)

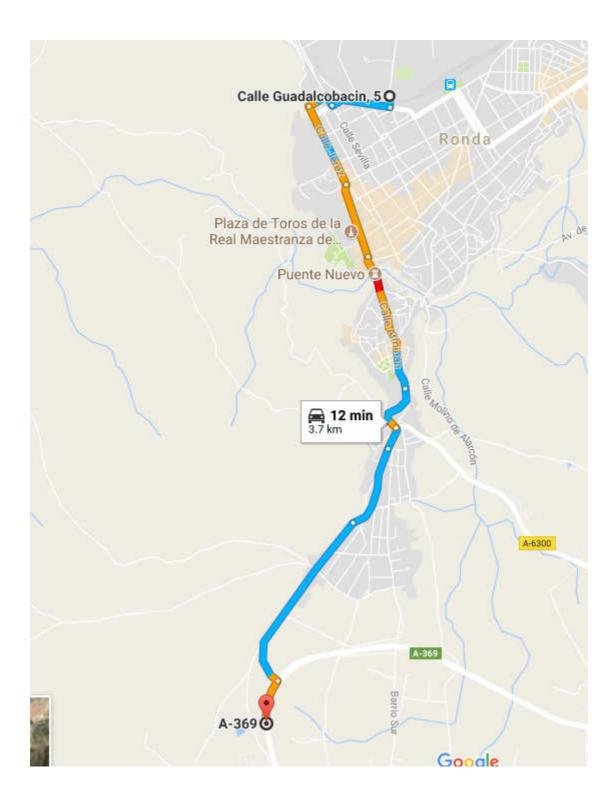
At the roundabout, take the first exit right, and continue for about 2km until you reach the **A-369** direction **Algeciras**, turn right. (as map below)

As you go towards the Barrio San Francisco through the old town, watch out for this signpost. It's a narrow stretch, where you Yield right of way to oncoming traffic






There's another one as you leave the Barrio San Francisco, towards Camping Sur



Some Photos or visit:

https://www.google.com/maps/place/29400+Ronda,+M%C3%A1laga,+Spain/@36.740668,-5.1756688,14z/data=!3m1!4b1!4m5!3m4!1s0xd0d3143e258a279:0x94358021349a5ba2!8m2!3d36. 746209!4d-5.1612251

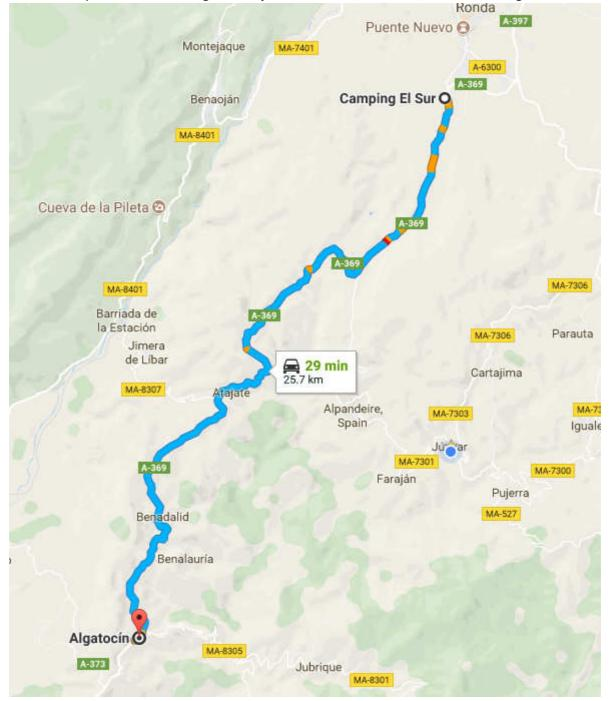


STEP 3. RONDA to JUBRIQUE

Ok were now on the **A-369** going South West.

It's a mountain road, and you will have exited near the Camping El Sur.

Continue on past the White Villages of Atajate, Benaldalid, Benaluria, and arrive at Algatocin.



When you enter **Algatocin** the is a country supermarket "Super Genal" on your right, with the most interesting selection, including great wines, fruit & veg, plants & trees, pots & pans, you name it they've got it.



Continue on until the next major junction, marked Estepona, Jubrique and Genalguacil (below)





Algatocin to Jubrique MA-8305

	📀 📾 📱 🖒 🛧	× ·	Asso MARigo Benalauria	
•	Algatocín, 29491, Málaga, Spain Jubrique, 29492, Málaga, Spain	Q. *#		
÷				
	Leave now 👻	OPTIONS	A355	
Ð	Send directions to your phone	_	MA-8305	15 11 26
	via MA-8305 Fastest route, the usual traffic	25 min 13.1 km	Algatocín	Le station
	DETAILS	A-373	A30	■ 25 min ■ 25 min 131 km
				MARDA

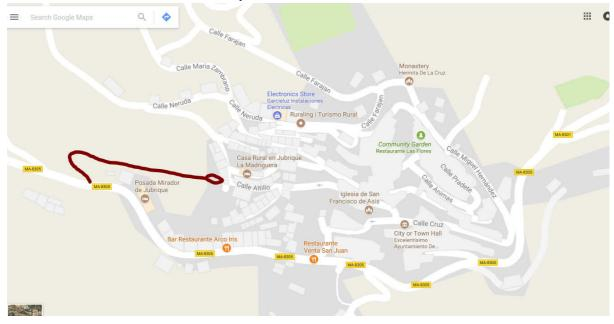
Looks like a Richter scale, it's a bit twisty and downhill!

Continue on down to the river at the **Venta San Juan** (Restaurant & Bar) and up to the next junction, which is **Jubrique or Genalguacil**, **keep LEFT**.



Entering JUBRIQUE. DO NOT USE GPS TO FIND THE HOUSE. Because of pedestrianised streets, GPS brings you half way around the world via the top of the village.

You are entering from the left-hand side, just before the first buildings and Hotel, there's a left turn. The red line marks the track into "Cortijo Retarta"



View as you enter Jubrique, there's a road sign with 40 and TRAVESIA



It's a sharp turn left, if you prefer, continue on 100 to the hotel (or bar beside) have a coffee and turn around.

View from opposite direction towards Algatocin.



Continue on up the track, and you will come to a house on a bend, go round the bend, and continue on (above the back of the Hotel) and when it splits in two, take the left side, and drive up to the back entrance of the house.



(East) Algatocin left, Jubrique right (West) Redline is the track. You can see the pool of Retarta on the right.

Calle Guardia, 13 29492 Jubrique, Málaga, Spain 36.564508, -5.216957

